



INTRODUCTION	
MISSION	4
F AND 45 YEAR MAININEN AND BY AND	
5 AND 15 YEAR MAINTENANCE PLANS	4
BACKGROUND	4
Progress to Date	4
2007 HIGHLIGHTS	6
MAINTENANCE ACTIVITIES	<i>6</i>
FIELD INSPECTIONS	
GEOGRAPHIC INFORMATION SYSTEM (GIS) DEVELOPMENT	
REGULATORY ITEMS	
FINANCIAL REPORT	10
A LOOK AHEAD TO 2008	11
A LOOK AILEAD TO 2000	11
CENTENNIAL PLANS	11
NEW WEB SITE	
MAINTENANCE ACTIVITIES	11
APPENDIX – 15 YEAR MAINTENANCE PLAN	

Cover Page: Hall's Stream along the Quebec – New Hampshire boundary (August 2007).



Commission de la frontière internationale



# Introduction

This is the 83<sup>rd</sup> Annual Joint Report of the International Boundary Commission (IBC), and sets out how the boundary between Canada and the United States – from Atlantic to Pacific Oceans, and from Pacific Ocean to Beaufort Sea – was maintained in 2007. This Report is an overview of activities, and correlates maintenance activities with short- and long-term maintenance plans.

For the first time the report will be published on-line. This will support broad access to the information while minimizing printing and distribution. The report will be produced in two parts. First, this narrative will be available for download on the IBC website. The second part containing the technical appendices as required by treaty will be stored in a Geographic Information System (GIS) data base. A nominal number of hard copies will be produced for formal distribution and archival purposes.

The boundary between Canada and the United States came into being as a result of 20 Treaties, Conventions, Protocols, Decisions and Awards between the 1783 *Treaty of Peace* (between Great Britain and the United States) and the 1925 *International Boundary Treaty* (between the United States and Canada). Although there were sundry "Commissaries" and ad hoc boundary commissions over the years, the IBC dates itself to the 1908 *Treaty of Washington*. This treaty appointed two Commissioners to locate and mark the boundary between the two countries. A permanent IBC, established by the 1925 Treaty, has a mandate to maintain the boundary under the supervision of the two Commissioners.

The IBC's mandate is thus found in the 1908 and 1925 treaties, and for the Canadian section, in the *International Boundary Commission Act*, 1960. It is structured in a Canadian and a United States section, each of which reports to its respective Commissioner. Technical, administrative and policy personnel within each section are supplemented by seasonal employees. The Canadian Commissioner is Peter Sullivan, who has been appointed by Order in Council by virtue of being the Surveyor General for Canada Lands. The United States Commissioner until July 2007 was Dennis Schornack, appointed by the President of the United States. For the latter half of 2007, the acting United States Commissioner was David Bernhardt, appointed by the President of the United States. Mr. Bernhardt also serves as the Solicitor to the Department of the Interior.

The International Boundary Commission recognizes former Commissioner Schornack for his service between April 08, 2002 and July 10, 2007, and wishes him well in his future endeavours.



Peter Sullivan Canadian Commissioner



David Bernhardt United States Commissioner



Dennis Schornack United States Commissioner







#### **MISSION**

"The Commissioners appointed under the provisions of the Treaty of April 11, 1908, are hereby jointly empowered and directed: to inspect the various sections of the boundary line between the Dominion of Canada and the United States and between the Dominion of Canada and Alaska at such times as they shall deem necessary; to repair all damaged monuments and buoys; to relocate and rebuild monuments which have been destroyed; to keep the boundary vistas open; to move boundary monuments to new sites and establish such additional monuments and buoys as they shall deem desirable; to maintain at all times an effective boundary line between the Dominion of Canada and the United States and between the Dominion of Canada and Alaska"

(Treaty of Washington 1925)1

Defining an *effective boundary line* varies according to the social, geographical and administrative needs along the boundary. This results in a diversity of maintenance needs.

### 5 and 15 Year Maintenance Plans

## Background

In 2004, a revised maintenance plan<sup>2</sup> (consisting of 5 and 15 year forecasts) was developed by both Commissioners to better address the priorities of the IBC. The 15-year forecast was designed to address recurring routine maintenance (brush clearing, monument maintenance and surveying); the 5-year plan focuses on projects designed to modernize the IBC's operations and address a number of extraordinary issues along the boundary. These include replacing aging maritime range marks, modernizing map generation and processing a backlog of survey data. The revised maintenance plan replaced the previous iteration from 1996 and took effect in 2005.


## Progress to Date

The 5-year forecast table (Fig. 1) shows that several maintenance items have been delayed, and that there is a significant lag between expected and actual maintenance, for several reasons (Fig. 3). First, only the Canadian Section has been funded for the maintenance plan. Second, boundary mapping has not proceeded as forecast, because efficiencies have been sought in partnerships with other agencies. Both the Royal Canadian Mounted Police (RCMP) and the United States Geological Survey (USGS) are being approached to provide imagery, which will reduce costs. In addition, the North Line (Maine – New Brunswick) was mapped as a pilot project to allow standards to be developed before proceeding with large-scale production. Third, there were significant costs forecast for surveying the British Columbia – Alaska boundary. Activity in this section of the boundary was delayed given the remoteness and the associated logistical and safety issues. Fourth, after initial work on the Point Roberts – Boundary Bay range marks, the

<sup>&</sup>lt;sup>1</sup> Treaty regarding the Demarcation of the Boundary between the United States and Canada. Signed February 24, 1925. British Treaty Series 1925/37, U.S. Treaty Series 720

<sup>&</sup>lt;sup>2</sup> Paquette & Moore. Report on the Present State of Maintenance of the United States and Canada Boundary and Recommendations for the Future. February 2004.







United States Coast Guard agreed to assist with the design of new marks. This has had the effect of delaying the work, but the cost will be significantly less.

Years	PROJECT PROPOSED	PERCENTAGE COMPLETE
	St. Francis River, GPS survey and marking boundary	Completed in 2004
	Pt. Roberts Range Towers, construction	30% Complete
6	Boundary Mapping	5% Complete
2005-2009	Survey Data Processing / Adjustment	50% Complete
-500	Implementation of GIS Technology	5% Complete
7	Halls Stream, surveying and marking boundary	60% Complete
	49th Parallel to the Pacific, monumenting and GPS	Completed in 2006
	SE Alaska / Portland Canal, GPS Surveying	No work completed

Fig. 1 – Summary of 5-Year Plan (non-recurring projects)

The 15-year forecast table (see Fig. 2 and Appendix) is a very real appraisal of the IBC project progress. Of the 17 unique maintenance items on the list from 2005-2007: 11 have been completed (64%), 3 are ongoing (18%), and 3 have yet to be started (18%)

Although significant progress is being made, adjustments will be required such that the 15-year plan can be realized. Strategies being employed to close the gap on the 15-year plan include: utilizing new technology, reviewing vista clearing requirements and developing partnerships with key users of the boundary. It is hoped that these strategies, in conjunction with sufficient funding, will ensure that the long range plan is realized.

#### 15 Year Maintenance Progress

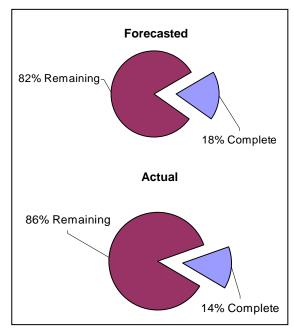


Fig. 2 - Progress against 15 year plan

#### **5 Year Maintenance Progress**

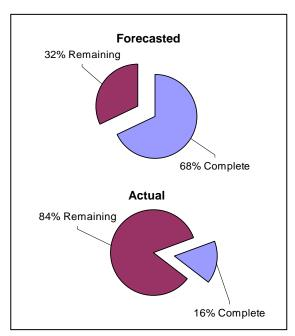


Fig. 3 – Progress against 5 year plan





# 2007 Highlights

#### Maintenance Activities

Maintenance activities focused on two main sections of the international boundary: Hall's Stream (Quebec – New Hampshire), and Lake of the Woods to Lake Superior (Ontario – Minnesota).

Hall's Stream has been listed as a priority maintenance project since 2004. Although the boundary was established by 1842 treaty down the middle of the stream, by 1908 the stream had shifted in location. Some of the shifts were gradual; others were sudden. The 1908 treaty thus established the boundary as a series of straight courses; some followed the 1842 channel and some followed the 1908 channel. However, the stream has continued to shift in location, by as much as 200 m (656 ft) over the past century. It is now necessary to monument the many turning points (of the straight courses) on land. From May to September, 165 boundary turning points were established and a 2 m (6.6 ft) wide line of sight was cleared.



Surveying along Hall's Stream. IBC staff eschew the 'Robert Broom' dress code for field work<sup>3</sup>

The Lake of the Woods to Lake Superior boundary is commonly divided into two sub-sections:

- a) From Lake Superior to Rainy River, and
- b) From Rainy River to Lake of the Woods.

The former sub-section is primarily a 467 km (290 mi) remote water boundary accessible by canoe. It is little wonder that only modest maintenance has occurred over this sub-section in the last century. The latter sub-section, in contrast, is easily accessible because Rainy River passes through developed farmland and Lake of the Woods is a popular tourist destination. The field

<sup>&</sup>lt;sup>3</sup>The Scottish paleontologist Robert Broom is well known for his discovery of an *Australopithecus africanus* fossil. The professor was notorious for conducting field work in a formal dark suit complete with top hat. When temperatures increased, his garb became less orthodox. Trinkaus & Shipman. *The Neanderthals: Changing the Image of Mankind.* Pimlico. 1994. Quoted in: Bryson. *A Short History of Nearly Everything.* Broadway Books. 2003.



# Commission de la frontière internationale



work along both of these sub-sections resulted in the inspection of 674 monuments; 589 were in good condition and 85 were either missing or in poor condition.



A view across South Fowl Lake on the Ontario-Minnesota boundary

Supplementing these two major field projects were several one-off maintenance activities:

- The clearing of the vista along the 49<sup>th</sup> Parallel through 77 km (48 mi) of the Cascade Range and 99 km (62 mi) of the Kootenay Range was initiated through a private contractor. A total of 42 km (26 mi) of the Kootenay Range was cleared.
- A contract was initiated for the construction and installation of replacement range towers at Point Roberts and across Boundary Bay (British Columbia - Washington). The locations of the existing range towers were re-surveyed, and two railings - that were menacing sea-birds – were repaired.
- On the North Line (Maine New Brunswick), a 50 km (31 mi) vista clearing contract was completed.<sup>4</sup>
- A contract was issued for the repair of range marks at Passamaquoddy Bay.
- On the West Line (Vermont Quebec), four decorative obelisks were set at three border crossings: Beecher Falls – East Hereford, Hereford – Canaan, Norton – Stanhope. Also, at the request of Canada Border Services Agency, the boundary was re-established for road painting and sign placement purposes.

<sup>&</sup>lt;sup>4</sup> The setting is now tranquil, a far cry from the winter of 1839 which saw the outbreak of the "Pork and Beans War." Carroll. *A good and wise measure: The search for the Canadian-American Boundary, 1783 – 1842.* University of Toronto Press. 2001. p.208.





• On the 49th parallel along the Manitoba – North Dakota boundary vegetation was cleared from within 200 m (656 ft) of the various border crossings, and monuments were painted.



Fig. 4 - Location of IBC Maintenance activities in 2007


Over 770 km (478 mi) of the boundary was covered in this year's maintenance program. Although this might seem paltry compared to the total length of the Canada-US boundary of 8,891 km (5,525 mi), the length maintained in 2007 equates to the boundary between Colombia and Peru or twice the boundary between France and Germany<sup>5</sup>.

#### Field Inspections

- In February, both Commissioners were in Point Roberts (Washington) and Delta and Surrey (British Columbia) to host Town Hall meetings on the Boundary Bay range marks, and to inspect construction by a United States landowner near the boundary.
- In March, staff held meetings in Spokane (Washington), Blaine (Washington), and Swanton (Vermont) with Border Patrol and the RCMP to inform them of the forthcoming maintenance activities.
- In June, staff attended a public meeting in Stanstead (Quebec) on the proposed closure
  of three streets connecting the town to Derby Line (Vermont).
- In June, the Advisor to the Canadian Commissioner visited the Hall's Stream area.

<sup>&</sup>lt;sup>5</sup> Also equivalent to 38,726 chains, an English unit of distance long used by surveyors. Furlong & Gleditsch. The Boundary Dataset. *Conflict Management & Peace Science* 29(1): 93. 2003.







- In July, the Canadian Commissioner investigated a land slide along Tomifobia River (Quebec – Vermont). It was suspected that the slide had nothing to do with IBC activities; a geomorphologist (landslide expert) confirmed this assessment.
- In July, staff inspected the monuments and vegetation growth along the 49<sup>th</sup> Parallel (Montana British Columbia).



A view along the 49<sup>th</sup> Parallel in the Kootenay Range

- Staff investigated the complaint of a landowner in Stanstead (Quebec) that a tree felled during boundary maintenance had damaged a fence. The evidence, however, was that the tree had fallen as a result of strong winds.
- In December, staff inspected construction by a United States landowner near the boundary at Oroville (Washington).

# Geographic Information System (GIS) Development

The conceptual design of the IBC GIS was contracted to the Environmental and Systems Research Institute (ESRI). The GIS will be used to modernize information management in the IBC. Applications will include: managing the 15 year maintenance cycle, generating automated maps on demand and managing field logistics. Although the GIS is expected to be fully functional by 2010, components should come on-line early in 2009.

# Regulatory Items

The mandate of the IBC includes maintaining a clear boundary line. As part of this mandate, authorization was granted by the Commissioners for the following projects:

- Constructing a pipeline near Baileyville (Maine) beneath the St. Croix River.
- Removing 20 trees from the Peace Arch State Park in Blaine (Washington).
- Installing a tide gauge on a range mark in Boundary Bay.
- Paving roadways near the Metaline Falls and Frontier (Washington) points of entry.
- Repairing buildings at the Jackman (Maine) port of entry





# Financial Report<sup>6</sup>

	Expended By U.S. Section	Expended By Cdn. Section
Total to March 31, 2006:	(U.S. \$) \$11,969,167.38	(Canadian \$) \$12,975,585.77
From April 1, 2006 to March 31, 2007		
Maine - New Brunswick (North Line)	\$75,644.00	
Quebec – Vermont (West Line)		\$167,340.00
British Columbia – Washington (49 <sup>th</sup> Parallel)		\$82,906.00
Quebec - New Hampshire (Halls Stream)		\$172,566.00
Montana – British Columbia (49 <sup>th</sup> Parallel)	\$186,00000	
Quebec - Maine Clearing Contract (Highlands)		\$213,000.00
Vista Clearing Contract North Line	\$80,000.00	
Vista Clearing Contract Southeast Alaska – British Columbia		\$643,695.00
Passamaquoddy Bay Range Mark Maintenance Contract	\$15,000.00	
Vista Clearing Contract Inspections	\$720.00	\$21,923.00
ESRI Development GIS Contract	\$49,027.00	
Point Roberts Range Tower Repair Contract	\$174,820.00	
Other Expenditures		
Pt. Roberts and Blaine Range Lights		\$105.00
USGS Map ortho rectification	\$10,000.00	
Joint Annual Reports (writing)	\$7,582.00	
Joint Annual Report for 2003 (writing)		\$15,565.00
Boundary Monuments		\$2,849.00
Purchase GPS equipment	\$11,967.00	
Capital Equipment		\$48,018.00
Vehicle purchase (Track vehicle & Backhoe)	\$187,717.00	
Total Station		\$20,012.00
Vehicle licences/repairs		\$23,409.00
Field equipment support service (NRCan)		\$22,185.00
Database compilation		\$17,420.00
Total to Date	\$12,767,644.38	\$14,426,578.77

<sup>6</sup> The financial report does not correspond well to 2007 activities; it primarily deals with 2006 activities.





# A Look Ahead to 2008

#### Centennial Plans

Next year, of course, marks the centennial anniversary of the IBC. Revelry celebrating this remarkable period of cooperation between the two nations is intended. The theme of the year will be "Maintaining a Peaceful Boundary for more than a century". Two events are planned for June 2008 - at the Peace Arch Park (on the British Columbia – Washington boundary at Surrey - Blaine) and at the Canadian Embassy in Washington D.C. Two historic plaques will be placed on monuments close to the Peace Arches to commemorate the event. In addition a decorative medallion with the IBC logo emblazoned thereon is planned as the official memento of the event.

In addition to these two major celebrations, numerous other activities are planned:

- Three articles about the IBC will be written, for circulation to major newspapers across both countries.
- A commemorative pin (less ornate than the medallion) is planned for wider circulation.
- A new poster and brochure will be developed.
- A 100-page book on the history of the boundary will be produced.

#### New Web Site

A redesign of the web site<sup>7</sup> is planned for the upcoming year. Among other things, the new site will feature an in-depth history of the boundary and of the IBC, as well as access to Annual Joint Reports and boundary monument coordinate values.

#### Maintenance Activities

Several of the items listed in the 5-year plan (priority projects) are scheduled to either commence or be completed in 2008. Among them:

- Hall's Stream (Quebec New Hampshire) Completing surveying and monumenting.
- Point Roberts & Boundary Bay Completing installing range marks.
- British Columbia Southeast Alaska Surveying and monumenting.
- Highlands (Quebec Maine) Inspecting boundary monuments.

The latter two are the most rugged sections of the entire boundary. Logistically, they represent large challenges. In addition to these priority projects, it is expected that the vista will be cleared between the Cascade and Kootenay Ranges, and that the West Line (Quebec – Vermont) will be assessed to determine the requirements for the 2009 season.

<sup>&</sup>lt;sup>7</sup> Current Domain in use - <a href="http://www.internationalboundarycommission.org">http://www.internationalboundarycommission.org</a>





Respectfully Submitted:

Peter Sullivan

Canadian Commissioner

Date:

# **Canadian Section**

575-615 Booth Street Ottawa, Ontario K1A 0E9 Canada Tel. (613) 992-1294 Fax (613) 947-1337 1 mi Bhral

David Bernhardt United States Commissioner

12/2/2008

Date:

#### **United States Section**

2401 Pennsylvania Ave. N.W., suite 475 Washington, D.C. 20037 U.S.A. Tel. (202) 736-9102 Fax (202) 254-4562








# Appendix A – 15 Year Maintenance Plan

YEAR	PROJECT PROPOSED	PERCENTAGE COMPLETE
	Passamaquoddy Bay, inspection & clearing	Completed in 2007
	North Line & Monument Brook, vista clearing	40% complete
	Southwest & South Line, clearing & monumentation	Completed in 2005
2	Highlands (S.W. Section), vista clearing	Completed in 2006
2005	West Line (Vt- Que) brush, side clear, monumentation	50% complete
	49 <sup>th</sup> Parallel (PembTurtle Mts.), vista clearing	Completed in 2006
	49 <sup>th</sup> Parallel(Foothills to W. Koot.), vista clearing	Completed in 2006
	S.E. Alaska / Portland Canal, monumentation & clearing	50% complete
	St. Clair River, monumentation & GPS surveying	Completed in 2005
		100/
	North Line & Monument Brook, vista clearing	40% complete
	Southwest & South Line, monumentation	Completed in 2005
90	Highlands (S.W. Section), vista clearing	Completed in 2005
2006	West Line (NY- Que) brush, side clear, monumentation	50% complete
,,,	Rainy River, inspection & monumentation	Completed in 2007
	49 <sup>th</sup> Parallel (Pemb Turtle Mts.), vista clearing	Completed in 2006
	49 <sup>th</sup> Parallel (Foothills to W. Koot.), vista clearing	Completed in 2006
	St. John River, inspection & monumentation	No work
	Southwest & South Line, monumentation	Completed in 2005
	Highlands (N.E. Section), vista clearing	Completed in 2005
	West Line (N.Y Que), brush, side clear, monumentation	No work
_	St. Mary's River, inspection & monumentation	Completed in 2005
2007	Rainy River, inspection & monumentation	Completed in 2007
	49 <sup>th</sup> Parallel (Minn Man.), vista clearing	Completed in 2004
	49 <sup>th</sup> Parallel (Foothills to W. Koot.), vista clearing	Completed in 2006
	49 <sup>th</sup> Parallel (Fraser & Columbia V.), vista clearing	Completed in 2005
	141 <sup>st</sup> Meridian, vista clearing	No work
<u> </u>		
	The state of the s	TVO WOTA
	Passamaquoddy Bay, inspection & clearing	Future work
8	Passamaquoddy Bay, inspection & clearing	Future work
800	Passamaquoddy Bay, inspection & clearing Highlands (NE Section), vista clearing	Future work Completed in 2006
2008	Passamaquoddy Bay, inspection & clearing Highlands (NE Section), vista clearing West Line (N.YQue.), monumentation	Future work Completed in 2006 Future work
2008	Passamaquoddy Bay, inspection & clearing Highlands (NE Section), vista clearing West Line (N.YQue.), monumentation St. Lawrence River, inspection & monumentation	Future work Completed in 2006 Future work Future work







Southwest and South Line, vista clearing   Highlands (N.E. Section), vista clearing   Niagara River, inspection & monumentation   49th Parallel (Similk, to Columbia V.), vista clearing   141st Meridian, vista clearing & GPS Surveying      St. Croix River, inspection & monumentation   Southwest and South Line, vista clearing   Highlands (S.W. Section), vista clearing   Highlands (S.W. Section), vista clearing   Highlands (S.W. Section), vista clearing   49th Parallel (Prairies), monumentation & clearing   49th Parallel (Similk, to Columbia V.), vista clearing   49th Parallel (Fraser & Columbia V.), vista clearing   141st Meridian, vista clearing & GPS Surveying      Passamaquoddy Bay, inspection & clearing   North Line & Monument Brook, vista clearing   S.t. Francis River, vista clearing   Southwest and South Line, vista clearing   Future Work   Highlands (S.W. Section), vista clearing   West Line (Vt- Que), vista clearing & monumentation   Detroit River, inspection & monumentation   Lake Sup. To Rainy River, monumentation & clearing   Future Work   Halls Stream, vista clearing   West Line (N.Y Que), vista clearing & monumentation   Highlands (S.W. Section), vista clearing   Future Work   Halls Stream, vista clearing   West Line (N.Y Que), vista clearing & monumentation   Lake Sup. To Rainy River, inspection & monumentation   Lake Sup. To Rainy River, inspection & monumentation   Highlands (N.E. Section), vista clearing   Future Work   Pt. Roberts Range Towers, inspection & refurbish   Future Work   Pt. Roberts Range Towers, inspection & monumentation   Highlands (N.E. Section), vista clearing   Future Work   Pt. Roberts Range Towers, inspection & monumentation   Highlands (N.E. Section), vista clearing   Future Work   Pt. Roberts Range Towers, inspection & monumentation   Highlands (N.E. Section), vista clearing   Future Work   Pt. Roberts Range Towers, inspection & monumentation   Highlands (N.E. Section), vista clearing   Future Work   Highlands (N.E. Section), vista clearing   Future Work   Highlands (			
Niagara River, inspection & monumentation 49th Parallel (Similk. to Columbia V.), vista clearing 141st Meridian, vista clearing & GPS Surveying  St. Croix River, inspection & monumentation Southwest and South Line, vista clearing Highlands (S.W. Section), vista clearing West Line (Vt- Que), vista clearing & monumentation 49th Parallel (Prairies), monumentation & clearing 49th Parallel (Fraser & Columbia V.), vista clearing 49th Parallel (Fraser & Columbia V.), vista clearing 141st Meridian, vista clearing & GPS Surveying  Passamaquoddy Bay, inspection & clearing North Line & Monument Brook, vista clearing Southwest and South Line, vista clearing Southwest and South Line, vista clearing West Line (Vt- Que), vista clearing & monumentation Detroit River, inspection & monumentation Detroit River, inspection & monumentation Lake Sup. To Rainy River, monumentation & clearing S.W. Branch of St. John River, insp. & monumentation Highlands (S.W. Section), vista clearing West Line (N.Y Que), vista clearing & monumentation Lake Sup. To Rainy River, inspection & monumentation Highlands (S.W. Section), vista clearing West Line (N.Y Que), vista clearing & monumentation Lake Sup. To Rainy River, inspection & monumentation Lake Sup. To Rainy River, inspection & monumentation Highlands (S.W. Section), vista clearing Future Work  S.W. Branch of St. John River, inspection & refurbish Future Work  S.W. Branch of St. John River, inspection & refurbish Future Work  S.W. Branch of St. John River, inspection & refurbish Future Work Future Work  S.W. Branch of St. John River, inspection & monumentation Highlands (N.E. Section), vista clearing West Line (N.Y Que), vista clearing & monumentation Highlands (N.E. Section), vista clearing Future Work	600	Southwest and South Line, vista clearing	
141st Meridian, vista clearing & GPS Surveying  St. Croix River, inspection & monumentation Southwest and South Line, vista clearing Highlands (S.W. Section), vista clearing West Line (Vt- Que), vista clearing & monumentation 49th Parallel (Prairies), monumentation & clearing 49th Parallel (Similk. to Columbia V.), vista clearing 49th Parallel (Fraser & Columbia V.), vista clearing 141st Meridian, vista clearing & GPS Surveying  Passamaquoddy Bay, inspection & clearing North Line & Monument Brook, vista clearing Southwest and South Line, vista clearing West Line (Vt- Que), vista clearing & monumentation Detroit River, inspection & monumentation Detroit River, inspection & monumentation Lake Sup. To Rainy River, monumentation & clearing S.W. Branch of St. John River, insp. & monumentation Highlands (S.W. Section), vista clearing West Line (N.Y Que), vista clearing & monumentation Lake Sup. To Rainy River, inspection & monumentation Lake Sup. To Rainy River, inspection & monumentation Highlands (S.W. Section), vista clearing Future Work  8.W. Branch of St. John River, inspection & monumentation Lake Sup. To Rainy River, inspection & monumentation Lake Sup. To Rainy River, inspection & monumentation Lake Sup. To Rainy River, inspection & monumentation Highlands (S.W. Section), vista clearing Future Work  8.W. Branch of St. John River, inspection & refurbish Future Work  S.W. Branch of St. John River, inspection & refurbish Future Work  Future Work  S.W. Branch of St. John River, inspection & refurbish Future Work  Future Work  Future Work  Future Work  S.W. Branch of St. John River, inspection & refurbish Future Work		Highlands (N.E. Section), vista clearing	
141st Meridian, vista clearing & GPS Surveying  St. Croix River, inspection & monumentation Southwest and South Line, vista clearing Highlands (S.W. Section), vista clearing West Line (Vt- Que), vista clearing & monumentation 49th Parallel (Prairies), monumentation & clearing 49th Parallel (Similk. to Columbia V.), vista clearing 49th Parallel (Fraser & Columbia V.), vista clearing 141st Meridian, vista clearing & GPS Surveying  Passamaquoddy Bay, inspection & clearing North Line & Monument Brook, vista clearing Southwest and South Line, vista clearing West Line (Vt- Que), vista clearing & monumentation Detroit River, inspection & monumentation Detroit River, inspection & monumentation Lake Sup. To Rainy River, monumentation & clearing S.W. Branch of St. John River, insp. & monumentation Highlands (S.W. Section), vista clearing West Line (N.Y Que), vista clearing & monumentation Lake Sup. To Rainy River, inspection & monumentation Highlands (S.W. Section), vista clearing Future Work  8.W. Branch of St. John River, inspection & monumentation Lake Sup. To Rainy River, inspection & monumentation  Highlands (S.W. Section), vista clearing Future Work  8.W. Branch of St. John River, inspection & refurbish Future Work  S.W. Branch of St. John River, inspection & refurbish Future Work  8.W. Branch of St. John River, inspection & refurbish Future Work  Future Work  8.W. Branch of St. John River, inspection & refurbish Future Work  Future Work  1. S.W. Branch of St. John River, inspection & refurbish Future Work  Future Work  Future Work  Future Work		Niagara River, inspection & monumentation	Future Work
St. Croix River, inspection & monumentation Southwest and South Line, vista clearing Highlands (S.W. Section), vista clearing West Line (Vt- Que), vista clearing & monumentation 49th Parallel (Prairies), monumentation & clearing 49th Parallel (Similk. to Columbia V.), vista clearing 49th Parallel (Fraser & Columbia V.), vista clearing 141st Meridian, vista clearing & GPS Surveying  Passamaquoddy Bay, inspection & clearing North Line & Monument Brook, vista clearing St. Francis River, vista clearing Southwest and South Line, vista clearing Highlands (S.W. Section), vista clearing West Line (Vt- Que), vista clearing & monumentation Detroit River, inspection & monumentation Lake Sup. To Rainy River, monumentation & clearing S.W. Branch of St. John River, insp. & monumentation Highlands (S.W. Section), vista clearing S.W. Branch of St. John River, insp. & monumentation Lake Sup. To Rainy River, inspection & monumentation Lake Sup. To Rainy River, inspection & monumentation Highlands (S.W. Section), vista clearing West Line (N.Y Que), vista clearing & Future Work  S.W. Branch of St. John River, inspection & monumentation Lake Sup. To Rainy River, inspection & monumentation Lake Sup. To Rainy River, inspection & monumentation Lake Sup. To Rainy River, inspection & monumentation  Lake Sup. To Rainy River, inspection & monumentation  S.W. Branch of St. John River, inspection & refurbish  S.W. Branch of St. John River, inspection & refurbish  S.W. Branch of St. John River, inspection & monumentation Highlands (N.E. Section), vista clearing West Line (N.Y Que), vista clearing & monumentation  Highlands (N.E. Section), vista clearing West Line (N.Y Que), vista clearing & monumentation  Highlands (N.E. Section), vista clearing West Line (N.Y Que), vista clearing & monumentation	7	49th Parallel (Similk. to Columbia V.), vista clearing	
Southwest and South Line, vista clearing Highlands (S.W. Section), vista clearing West Line (Vt- Que), vista clearing & monumentation 49th Parallel (Prairies), monumentation & clearing 49th Parallel (Similk. to Columbia V.), vista clearing 49th Parallel (Fraser & Columbia V.), vista clearing 49th Parallel (Fraser & Columbia V.), vista clearing North Line & Monument Brook, vista clearing Southwest and South Line, vista clearing Southwest and South Line, vista clearing Highlands (S.W. Section), vista clearing West Line (Vt- Que), vista clearing & monumentation Detroit River, inspection & monumentation Lake Sup. To Rainy River, monumentation Highlands (S.W. Section), vista clearing S.W. Branch of St. John River, insp. & monumentation Highlands (S.W. Section), vista clearing West Line (N.Y Que), vista clearing & monumentation Lake Sup. To Rainy River, inspection & monumentation  Lake Sup. To Rainy River, inspection & monumentation  Lake Sup. To Rainy River, inspection & monumentation  Highlands (N.Y Que), vista clearing Pt. Roberts Range Towers, inspection & refurbish  S.W. Branch of St. John River, insp. & monumentation Highlands (N.E. Section), vista clearing West Line (N.Y Que), vista clearing & monumentation Highlands (N.E. Section), vista clearing West Line (N.Y Que), vista clearing & monumentation Highlands (N.E. Section), vista clearing Future Work		141st Meridian, vista clearing & GPS Surveying	
Southwest and South Line, vista clearing Highlands (S.W. Section), vista clearing West Line (Vt- Que), vista clearing & monumentation 49th Parallel (Prairies), monumentation & clearing 49th Parallel (Similk. to Columbia V.), vista clearing 49th Parallel (Fraser & Columbia V.), vista clearing 141st Meridian, vista clearing & GPS Surveying  Passamaquoddy Bay, inspection & clearing North Line & Monument Brook, vista clearing Southwest and South Line, vista clearing West Line (Vt- Que), vista clearing & monumentation Detroit River, inspection & monumentation Detroit River, inspection & monumentation Lake Sup. To Rainy River, monumentation Highlands (S.W. Section), vista clearing S.W. Branch of St. John River, insp. & monumentation Highlands (S.W. Section), vista clearing West Line (N.Y Que), vista clearing & monumentation Halls Stream, vista clearing West Line (N.Y Que), vista clearing Future Work  S.W. Branch of St. John River, inspection & monumentation Highlands (N.E. Section), vista clearing Future Work  S.W. Branch of St. John River, insp. & monumentation Highlands (N.E. Section), vista clearing West Line (N.Y Que), vista clearing & monumentation Highlands (N.E. Section), vista clearing West Line (N.Y Que), vista clearing & monumentation Highlands (N.E. Section), vista clearing West Line (N.Y Que), vista clearing & monumentation Highlands (N.E. Section), vista clearing West Line (N.Y Que), vista clearing & monumentation Highlands (N.E. Section), vista clearing West Line (N.Y Que), vista clearing & monumentation Highlands (N.E. Section), vista clearing Future Work			
Highlands (S.W. Section), vista clearing West Line (Vt- Que), vista clearing & monumentation 49th Parallel (Frairies), monumentation & clearing 49th Parallel (Similk. to Columbia V.), vista clearing 49th Parallel (Fraser & Columbia V.), vista clearing 141st Meridian, vista clearing & GPS Surveying  Passamaquoddy Bay, inspection & clearing North Line & Monument Brook, vista clearing Southwest and South Line, vista clearing Highlands (S.W. Section), vista clearing West Line (Vt- Que), vista clearing & monumentation Detroit River, inspection & monumentation Lake Sup. To Rainy River, monumentation & clearing 49th Parallel (PembTurtle Mts.), vista clearing S.W. Branch of St. John River, insp. & monumentation Highlands (S.W. Section), vista clearing West Line (N.Y Que), vista clearing & monumentation Lake Sup. To Rainy River, inspection & monumentation Halls Stream, vista clearing West Line (N.Y Que), vista clearing & monumentation Lake Sup. To Rainy River, inspection & monumentation Lake Sup. To Rainy River, inspection & monumentation Lake Sup. To Rainy River, inspection & refurbish  Future Work  S.W. Branch of St. John River, inspection & refurbish  S.W. Branch of St. John River, inspection & refurbish  Future Work  S.W. Branch of St. John River, inspection & monumentation Highlands (N.E. Section), vista clearing West Line (N.Y Que), vista clearing & monumentation Highlands (N.E. Section), vista clearing West Line (N.Y Que), vista clearing & monumentation Highlands (N.E. Section), vista clearing Future Work		St. Croix River, inspection & monumentation	
West Line (Vt- Que), vista clearing & monumentation 49th Parallel (Prairies), monumentation & clearing 49th Parallel (Similk. to Columbia V.), vista clearing 49th Parallel (Fraser & Columbia V.), vista clearing 141st Meridian, vista clearing & GPS Surveying  Passamaquoddy Bay, inspection & clearing North Line & Monument Brook, vista clearing St. Francis River, vista clearing Southwest and South Line, vista clearing Highlands (S.W. Section), vista clearing West Line (Vt- Que), vista clearing & monumentation Detroit River, inspection & monumentation Lake Sup. To Rainy River, monumentation & clearing S.W. Branch of St. John River, insp. & monumentation Highlands (S.W. Section), vista clearing West Line (N.Y Que), vista clearing West Line (N.Y Que), vista clearing & monumentation Lake Sup. To Rainy River, inspection & monumentation  Lake Sup. To Rainy River, inspection & monumentation  Lake Sup. To Rainy River, inspection & monumentation  Lake Sup. To Rainy River, inspection & refurbish  Future Work  Pt. Roberts Range Towers, inspection & refurbish  S.W. Branch of St. John River, insp. & monumentation  Highlands (N.E. Section), vista clearing West Line (N.Y Que), vista clearing & monumentation  Highlands (N.E. Section), vista clearing Future Work		Southwest and South Line, vista clearing	
49 th Parallel (Similk. to Columbia V.), vista clearing 49th Parallel (Fraser & Columbia V.), vista clearing 141st Meridian, vista clearing & GPS Surveying  Passamaquoddy Bay, inspection & clearing North Line & Monument Brook, vista clearing St. Francis River, vista clearing Southwest and South Line, vista clearing Highlands (S.W. Section), vista clearing West Line (Vt- Que), vista clearing & monumentation Detroit River, inspection & monumentation Lake Sup. To Rainy River, monumentation & clearing S.W. Branch of St. John River, insp. & monumentation Highlands (S.W. Section), vista clearing S.W. Branch of St. John River, insp. & monumentation Highlands (S.W. Section), vista clearing West Line (N.Y Que), vista clearing & monumentation Lake Sup. To Rainy River, inspection & monumentation Lake Sup. To Rainy River, inspection & monumentation Lake Sup. To Rainy River, inspection & refurbish Future Work  S.W. Branch of St. John River, insp. & monumentation Highlands (N.E. Section), vista clearing West Line (N.Y Que), vista clearing & monumentation Highlands (N.E. Section), vista clearing Future Work		Highlands (S.W. Section), vista clearing	
49 th Parallel (Similk. to Columbia V.), vista clearing 49th Parallel (Fraser & Columbia V.), vista clearing 141st Meridian, vista clearing & GPS Surveying  Passamaquoddy Bay, inspection & clearing North Line & Monument Brook, vista clearing St. Francis River, vista clearing Southwest and South Line, vista clearing Highlands (S.W. Section), vista clearing West Line (Vt- Que), vista clearing & monumentation Detroit River, inspection & monumentation Lake Sup. To Rainy River, monumentation & clearing S.W. Branch of St. John River, insp. & monumentation Highlands (S.W. Section), vista clearing S.W. Branch of St. John River, insp. & monumentation Highlands (S.W. Section), vista clearing West Line (N.Y Que), vista clearing & monumentation Lake Sup. To Rainy River, inspection & monumentation Lake Sup. To Rainy River, inspection & monumentation Lake Sup. To Rainy River, inspection & refurbish Future Work  S.W. Branch of St. John River, insp. & monumentation Highlands (N.E. Section), vista clearing West Line (N.Y Que), vista clearing & monumentation Highlands (N.E. Section), vista clearing Future Work	10	West Line (Vt- Que), vista clearing & monumentation	Estano Monta
49 th Parallel (Similk. to Columbia V.), vista clearing 49th Parallel (Fraser & Columbia V.), vista clearing 141st Meridian, vista clearing & GPS Surveying  Passamaquoddy Bay, inspection & clearing North Line & Monument Brook, vista clearing St. Francis River, vista clearing Southwest and South Line, vista clearing Highlands (S.W. Section), vista clearing West Line (Vt- Que), vista clearing & monumentation Detroit River, inspection & monumentation Lake Sup. To Rainy River, monumentation & clearing S.W. Branch of St. John River, insp. & monumentation Highlands (S.W. Section), vista clearing S.W. Branch of St. John River, insp. & monumentation Highlands (S.W. Section), vista clearing West Line (N.Y Que), vista clearing & monumentation Lake Sup. To Rainy River, inspection & monumentation Lake Sup. To Rainy River, inspection & monumentation Lake Sup. To Rainy River, inspection & refurbish Future Work  S.W. Branch of St. John River, insp. & monumentation Highlands (N.E. Section), vista clearing West Line (N.Y Que), vista clearing & monumentation Highlands (N.E. Section), vista clearing West Line (N.Y Que), vista clearing & monumentation Highlands (N.E. Section), vista clearing Future Work	20.	49th Parallel (Prairies), monumentation & clearing	Future vvork
Passamaquoddy Bay, inspection & clearing North Line & Monument Brook, vista clearing St. Francis River, vista clearing Southwest and South Line, vista clearing West Line (Vt- Que), vista clearing & Morth Line & Wonument Brook, vista clearing West Line (Vt- Que), vista clearing & Monumentation Detroit River, inspection & monumentation Lake Sup. To Rainy River, monumentation & clearing S.W. Branch of St. John River, insp. & monumentation Highlands (S.W. Section), vista clearing S.W. Branch of St. John River, insp. & monumentation Halls Stream, vista clearing West Line (N.Y Que), vista clearing & monumentation Lake Sup. To Rainy River, inspection & monumentation Highlands (S.W. Section), vista clearing Future Work  Puture Work  Future Work  S.W. Branch of St. John River, inspection & monumentation Future Work  Pt. Roberts Range Towers, inspection & refurbish  S.W. Branch of St. John River, insp. & monumentation Highlands (N.E. Section), vista clearing West Line (N.Y Que), vista clearing West Line (N.Y Que), vista clearing & monumentation Highlands (N.E. Section), vista clearing West Line (N.Y Que), vista clearing & monumentation Highlands (N.E. Section), vista clearing West Line (N.Y Que), vista clearing & monumentation Highlands (N.E. Section), vista clearing Future Work			
Passamaquoddy Bay, inspection & clearing North Line & Monument Brook, vista clearing St. Francis River, vista clearing Southwest and South Line, vista clearing Highlands (S.W. Section), vista clearing West Line (Vt- Que), vista clearing & Future Work  Lake Sup. To Rainy River, monumentation Lake Sup. To Rainy River, monumentation & clearing S.W. Branch of St. John River, insp. & monumentation Highlands (S.W. Section), vista clearing S.W. Branch of St. John River, insp. & monumentation Highlands (S.W. Section), vista clearing West Line (N.Y Que), vista clearing West Line (N.Y Que), vista clearing & Future Work  Pt. Roberts Range Towers, inspection & refurbish  S.W. Branch of St. John River, insp. & monumentation Lake Sup. To Rainy River, inspection & refurbish Future Work  S.W. Branch of St. John River, inspection & refurbish Future Work		·	
Passamaquoddy Bay, inspection & clearing North Line & Monument Brook, vista clearing St. Francis River, vista clearing Southwest and South Line, vista clearing Highlands (S.W. Section), vista clearing West Line (Vt- Que), vista clearing & monumentation Detroit River, inspection & monumentation Lake Sup. To Rainy River, monumentation & clearing Future Work  North Line vista & Monument Brook, vista clearing S.W. Branch of St. John River, insp. & monumentation Highlands (S.W. Section), vista clearing West Line (N.Y Que), vista clearing & monumentation Lake Sup. To Rainy River, inspection & monumentation Lake Sup. To Rainy River, inspection & monumentation Lake Sup. To Rainy River, inspection & refurbish  S.W. Branch of St. John River, inspection & refurbish  S.W. Branch of St. John River, inspection & refurbish  S.W. Branch of St. John River, inspection & refurbish  S.W. Branch of St. John River, inspection & refurbish  Future Work			
North Line & Monument Brook, vista clearing St. Francis River, vista clearing Southwest and South Line, vista clearing Highlands (S.W. Section), vista clearing West Line (Vt- Que), vista clearing & monumentation Detroit River, inspection & monumentation Lake Sup. To Rainy River, monumentation & clearing 49th Parallel (PembTurtle Mts.), vista clearing S.W. Branch of St. John River, insp. & monumentation Highlands (S.W. Section), vista clearing West Line (N.Y Que), vista clearing & monumentation Lake Sup. To Rainy River, inspection & monumentation Lake Sup. To Rainy River, inspection & monumentation Lake Sup. To Rainy River, inspection & monumentation  Hophands (Pemb Turtle Mts.), vista clearing Future Work  S.W. Branch of St. John River, inspection & refurbish  S.W. Branch of St. John River, inspection & refurbish  S.W. Branch of St. John River, inspection & monumentation Highlands (N.E. Section), vista clearing West Line (N.Y Que), vista clearing West Line (N.Y Que), vista clearing & monumentation Highlands (N.E. Section), vista clearing West Line (N.Y Que), vista clearing & monumentation Highlands (N.E. Section), vista clearing Future Work			
North Line & Monument Brook, vista clearing St. Francis River, vista clearing Southwest and South Line, vista clearing Highlands (S.W. Section), vista clearing West Line (Vt- Que), vista clearing & monumentation Detroit River, inspection & monumentation Lake Sup. To Rainy River, monumentation & clearing 49th Parallel (PembTurtle Mts.), vista clearing S.W. Branch of St. John River, insp. & monumentation Highlands (S.W. Section), vista clearing West Line (N.Y Que), vista clearing & monumentation Lake Sup. To Rainy River, inspection & monumentation Lake Sup. To Rainy River, inspection & monumentation Lake Sup. To Rainy River, inspection & monumentation  Hophands (Pemb Turtle Mts.), vista clearing Future Work  S.W. Branch of St. John River, inspection & refurbish  S.W. Branch of St. John River, inspection & refurbish  S.W. Branch of St. John River, inspection & monumentation Highlands (N.E. Section), vista clearing West Line (N.Y Que), vista clearing West Line (N.Y Que), vista clearing & monumentation Highlands (N.E. Section), vista clearing West Line (N.Y Que), vista clearing & monumentation Highlands (N.E. Section), vista clearing Future Work		Passamaquoddy Bay, inspection & clearing	
St. Francis River, vista clearing Southwest and South Line, vista clearing Highlands (S.W. Section), vista clearing West Line (Vt- Que), vista clearing & monumentation Detroit River, inspection & monumentation Lake Sup. To Rainy River, monumentation & clearing 49th Parallel (PembTurtle Mts.), vista clearing S.W. Branch of St. John River, insp. & monumentation Highlands (S.W. Section), vista clearing West Line (N.Y Que), vista clearing & monumentation Lake Sup. To Rainy River, inspection & monumentation Lake Sup. To Rainy River, inspection & monumentation Lake Sup. To Rainy River, inspection & monumentation  Hophands (Pemb Turtle Mts.), vista clearing Future Work  S.W. Branch of St. John River, inspection & refurbish  S.W. Branch of St. John River, inspection & refurbish  S.W. Branch of St. John River, inspection & refurbish  S.W. Branch of St. John River, inspection & monumentation Highlands (N.E. Section), vista clearing West Line (N.Y Que), vista clearing & monumentation Highlands (N.E. Section), vista clearing West Line (N.Y Que), vista clearing & monumentation Highlands (N.E. Section), vista clearing Future Work		, , , ,	
Southwest and South Line, vista clearing Highlands (S.W. Section), vista clearing West Line (Vt- Que), vista clearing & monumentation Detroit River, inspection & monumentation Lake Sup. To Rainy River, monumentation & clearing 49th Parallel (PembTurtle Mts.), vista clearing S.W. Branch of St. John River, insp. & monumentation Highlands (S.W. Section), vista clearing West Line (N.Y Que), vista clearing & monumentation Lake Sup. To Rainy River, inspection & refurbish  S.W. Branch of St. John River, inspection & refurbish  S.W. Branch of St. John River, insp. & monumentation Highlands (N.E. Section), vista clearing West Line (N.Y Que), vista clearing & monumentation Highlands (N.E. Section), vista clearing West Line (N.Y Que), vista clearing & monumentation Highlands (N.E. Section), vista clearing Future Work  Future Work  Future Work			
Highlands (S.W. Section), vista clearing West Line (Vt- Que), vista clearing & monumentation Detroit River, inspection & monumentation Lake Sup. To Rainy River, monumentation & clearing 49th Parallel (PembTurtle Mts.), vista clearing S.W. Branch of St. John River, insp. & monumentation Highlands (S.W. Section), vista clearing West Line (N.Y Que), vista clearing & monumentation Lake Sup. To Rainy River, inspection & refurbish  S.W. Branch of St. John River, inspection & refurbish  S.W. Branch of St. John River, insp. & monumentation Highlands (N.E. Section), vista clearing West Line (N.Y Que), vista clearing West Line (N.Y Que), vista clearing & monumentation Highlands (N.E. Section), vista clearing West Line (N.Y Que), vista clearing & monumentation Highlands (Minn Man.), vista clearing Future Work	_		Future Work
Detroit River, inspection & monumentation  Lake Sup. To Rainy River, monumentation & clearing  A9th Parallel (PembTurtle Mts.), vista clearing  North Line vista & Monument Brook, vista clearing  S.W. Branch of St. John River, insp. & monumentation  Highlands (S.W. Section), vista clearing  West Line (N.Y Que), vista clearing & monumentation  Lake Sup. To Rainy River, inspection & monumentation  Lake Sup. To Rainy River, inspection & monumentation  Lake Sup. To Rainy River, inspection & refurbish  S.W. Branch of St. John River, inspection & refurbish  S.W. Branch of St. John River, insp. & monumentation  Highlands (N.E. Section), vista clearing  West Line (N.Y Que), vista clearing & monumentation  Highlands (N.E. Section), vista clearing  West Line (N.Y Que), vista clearing & monumentation  Highlands (N.E. Section), vista clearing  West Line (N.Y Que), vista clearing & monumentation  Future Work  Future Work	1		
Detroit River, inspection & monumentation  Lake Sup. To Rainy River, monumentation & clearing  49th Parallel (PembTurtle Mts.), vista clearing  North Line vista & Monument Brook, vista clearing  S.W. Branch of St. John River, insp. & monumentation  Highlands (S.W. Section), vista clearing  West Line (N.Y Que), vista clearing & monumentation  Lake Sup. To Rainy River, inspection & monumentation  Lake Sup. To Rainy River, inspection & monumentation  Lake Sup. To Rainy River, inspection & refurbish  S.W. Branch of St. John River, inspection & refurbish  S.W. Branch of St. John River, insp. & monumentation  Highlands (N.E. Section), vista clearing  West Line (N.Y Que), vista clearing & monumentation  Highlands (N.E. Section), vista clearing  West Line (N.Y Que), vista clearing & monumentation  49th Parallel (Minn Man.), vista clearing  Future Work	7		
Lake Sup. To Rainy River, monumentation & clearing  49th Parallel (PembTurtle Mts.), vista clearing  North Line vista & Monument Brook, vista clearing  S.W. Branch of St. John River, insp. & monumentation  Highlands (S.W. Section), vista clearing  West Line (N.Y Que), vista clearing & monumentation  Lake Sup. To Rainy River, inspection & monumentation  Lake Sup. To Rainy River, inspection & monumentation  Lake Sup. To Rainy River, inspection & monumentation  Puture Work  Pt. Roberts Range Towers, inspection & refurbish  S.W. Branch of St. John River, insp. & monumentation  Highlands (N.E. Section), vista clearing  West Line (N.Y Que), vista clearing & monumentation  Highlands (N.E. Section), vista clearing  West Line (N.Y Que), vista clearing & monumentation  49th Parallel (Minn Man.), vista clearing  Future Work			
North Line vista & Monument Brook, vista clearing  S.W. Branch of St. John River, insp. & monumentation Highlands (S.W. Section), vista clearing  West Line (N.Y Que), vista clearing & monumentation Lake Sup. To Rainy River, inspection & monumentation Lake Sup. To Rainy River, inspection & monumentation Lake Sup. To Rainy River, inspection & refurbish  S.W. Branch of St. John River, inspection & refurbish  S.W. Branch of St. John River, insp. & monumentation Highlands (N.E. Section), vista clearing West Line (N.Y Que), vista clearing West Line (N.Y Que), vista clearing & monumentation Highlands (N.E. Section), vista clearing Future Work  Future Work			Completed in 2007
North Line vista & Monument Brook, vista clearing S.W. Branch of St. John River, insp. & monumentation Highlands (S.W. Section), vista clearing West Line (N.Y Que), vista clearing & monumentation Lake Sup. To Rainy River, inspection & monumentation Lake Sup. To Rainy River, inspection & monumentation Ptuture Work Pt. Roberts Range Towers, inspection & refurbish  S.W. Branch of St. John River, insp. & monumentation Highlands (N.E. Section), vista clearing West Line (N.Y Que), vista clearing & monumentation Highlands (N.E. Section), vista clearing West Line (N.Y Que), vista clearing & monumentation Holding & Monumentation Highlands (N.E. Section), vista clearing West Line (N.Y Que), vista clearing & monumentation Highlands (Minn Man.), vista clearing		, ,	•
S.W. Branch of St. John River, insp. & monumentation Highlands (S.W. Section), vista clearing  West Line (N.Y Que), vista clearing & monumentation  Lake Sup. To Rainy River, inspection & monumentation  Lake Sup. To Rainy River, inspection & monumentation  49th Parallel (Pemb Turtle Mts.), vista clearing Ptuture Work  Pt. Roberts Range Towers, inspection & refurbish  S.W. Branch of St. John River, insp. & monumentation  Highlands (N.E. Section), vista clearing  West Line (N.Y Que), vista clearing & monumentation  49th Parallel (Minn Man.), vista clearing  Future Work		, , , , , , , , , , , , , , , , , , , ,	
Highlands (S.W. Section), vista clearing  Halls Stream, vista clearing  West Line (N.Y Que), vista clearing & monumentation  Lake Sup. To Rainy River, inspection & monumentation  Completed in 2007  49th Parallel (Pemb Turtle Mts.), vista clearing  Ptuture Work  Pt. Roberts Range Towers, inspection & refurbish  S.W. Branch of St. John River, insp. & monumentation  Highlands (N.E. Section), vista clearing  West Line (N.Y Que), vista clearing & monumentation  49th Parallel (Minn Man.), vista clearing		North Line vista & Monument Brook, vista clearing	
Highlands (S.W. Section), vista clearing  Halls Stream, vista clearing  West Line (N.Y Que), vista clearing & monumentation  Lake Sup. To Rainy River, inspection & monumentation  Completed in 2007  49th Parallel (Pemb Turtle Mts.), vista clearing  Ptuture Work  Pt. Roberts Range Towers, inspection & refurbish  S.W. Branch of St. John River, insp. & monumentation  Highlands (N.E. Section), vista clearing  West Line (N.Y Que), vista clearing & monumentation  49th Parallel (Minn Man.), vista clearing			
Halls Stream, vista clearing  West Line (N.Y Que), vista clearing & monumentation  Lake Sup. To Rainy River, inspection & monumentation  Completed in 2007  49th Parallel (Pemb Turtle Mts.), vista clearing  Pture Work  Pt. Roberts Range Towers, inspection & refurbish  S.W. Branch of St. John River, insp. & monumentation  Highlands (N.E. Section), vista clearing  West Line (N.Y Que), vista clearing & monumentation  49th Parallel (Minn Man.), vista clearing			Future Work
Lake Sup. To Rainy River, inspection & monumentation  49th Parallel (Pemb Turtle Mts.), vista clearing Pt. Roberts Range Towers, inspection & refurbish  S.W. Branch of St. John River, insp. & monumentation Highlands (N.E. Section), vista clearing West Line (N.Y Que), vista clearing & monumentation  49th Parallel (Minn Man.), vista clearing  Future Work	2	, , ,	
Lake Sup. To Rainy River, inspection & monumentation  49th Parallel (Pemb Turtle Mts.), vista clearing Pt. Roberts Range Towers, inspection & refurbish  S.W. Branch of St. John River, insp. & monumentation Highlands (N.E. Section), vista clearing West Line (N.Y Que), vista clearing & monumentation  49th Parallel (Minn Man.), vista clearing  Future Work	201		
49th Parallel (Pemb Turtle Mts.), vista clearing Pt. Roberts Range Towers, inspection & refurbish  S.W. Branch of St. John River, insp. & monumentation Highlands (N.E. Section), vista clearing West Line (N.Y Que), vista clearing & monumentation Future Work  49th Parallel (Minn Man.), vista clearing			Completed in 2007
Pt. Roberts Range Towers, inspection & refurbish  S.W. Branch of St. John River, insp. & monumentation Highlands (N.E. Section), vista clearing  West Line (N.Y Que), vista clearing & monumentation  49th Parallel (Minn Man.), vista clearing		, , ,	•
S.W. Branch of St. John River, insp. & monumentation  Highlands (N.E. Section), vista clearing  West Line (N.Y Que), vista clearing & monumentation  49th Parallel (Minn Man.), vista clearing		Pt. Roberts Range Towers, inspection & refurbish	Future Work
Highlands (N.E. Section), vista clearing  West Line (N.Y Que), vista clearing & monumentation  49th Parallel (Minn Man.), vista clearing			
West Line (N.Y Que), vista clearing & monumentation  49th Parallel (Minn Man.), vista clearing		S.W. Branch of St. John River, insp. & monumentation	
49th Parallel (Minn Man.), vista clearing	_	Highlands (N.E. Section), vista clearing	
49th Parallel (Minn Man.), vista clearing	2013	West Line (N.Y Que), vista clearing & monumentation	Future Work
		49th Parallel (Fraser & Columbia V.), vista clearing	



Commission de la frontière internationale



	Passamaquoddy Bay, inspection & clearing	
2014	Highlands (N.E. Section), vista clearing	Future Work
20	West Line (N.Y Que), vista clearing & monumentation	Future Work
	49th Parallel (Minn Man.), vista clearing	
	Southwest & South Line, vista clearing	
	Highlands (N.E. Section), vista clearing	
2015	49th Parallel (Foothills to W. Koot.), vista clearing	Future Work
70	S.E. Alaska, vista clearing	Tutare Work
	Pt. Roberts Range Towers, inspection & refurbish	
	St. Clair River, inspection & monumentation	
	Southwest and South Line, vista clearing	
	Highlands (S.W. Section), vista clearing	
	West Line (Vt- Que), vista clearing & monumentation	
2016	St. Lawrence River, inspection & monumentation	Future Work
70	Rainy River, inspection & monumentation	Tatare Work
	49th Parallel (Foothills to W. Koot.), vista clearing	
	49th Parallel (Fraser & Columbia V.), vista clearing	
	S.E. Alaska, vista clearing	
	Passamaquoddy Bay, inspection & clearing	
	North Line & Monument Brook, vista clearing	
	North Line & Monument Brook, vista clearing St. John River, inspection & monumentation	
	North Line & Monument Brook, vista clearing St. John River, inspection & monumentation St. Francis River, vista clearing & mapping	
	North Line & Monument Brook, vista clearing St. John River, inspection & monumentation	
117	North Line & Monument Brook, vista clearing St. John River, inspection & monumentation St. Francis River, vista clearing & mapping Southwest and South Line, vista clearing Highlands (S.W. Section), vista clearing	Future Work
2017	North Line & Monument Brook, vista clearing St. John River, inspection & monumentation St. Francis River, vista clearing & mapping Southwest and South Line, vista clearing	Future Work
2017	North Line & Monument Brook, vista clearing St. John River, inspection & monumentation St. Francis River, vista clearing & mapping Southwest and South Line, vista clearing Highlands (S.W. Section), vista clearing	Future Work
2017	North Line & Monument Brook, vista clearing St. John River, inspection & monumentation St. Francis River, vista clearing & mapping Southwest and South Line, vista clearing Highlands (S.W. Section), vista clearing West Line (Vt- Que), vista clearing & monumentation	Future Work
2017	North Line & Monument Brook, vista clearing St. John River, inspection & monumentation St. Francis River, vista clearing & mapping Southwest and South Line, vista clearing Highlands (S.W. Section), vista clearing West Line (Vt- Que), vista clearing & monumentation St. Mary's River, inspection & monumentation	Future Work
2017	North Line & Monument Brook, vista clearing St. John River, inspection & monumentation St. Francis River, vista clearing & mapping Southwest and South Line, vista clearing Highlands (S.W. Section), vista clearing West Line (Vt- Que), vista clearing & monumentation St. Mary's River, inspection & monumentation Rainy River, inspection & monumentation	Future Work
2017	North Line & Monument Brook, vista clearing St. John River, inspection & monumentation St. Francis River, vista clearing & mapping Southwest and South Line, vista clearing Highlands (S.W. Section), vista clearing West Line (Vt- Que), vista clearing & monumentation St. Mary's River, inspection & monumentation Rainy River, inspection & monumentation 49th Parallel (PembTurtle Mts.), vista clearing	Future Work
2017	North Line & Monument Brook, vista clearing St. John River, inspection & monumentation St. Francis River, vista clearing & mapping Southwest and South Line, vista clearing Highlands (S.W. Section), vista clearing West Line (Vt- Que), vista clearing & monumentation St. Mary's River, inspection & monumentation Rainy River, inspection & monumentation 49th Parallel (PembTurtle Mts.), vista clearing 49th Parallel (Foothills to W. Koot.), vista clearing S.E. Alaska, vista clearing	Future Work
2017	North Line & Monument Brook, vista clearing St. John River, inspection & monumentation St. Francis River, vista clearing & mapping Southwest and South Line, vista clearing Highlands (S.W. Section), vista clearing West Line (Vt- Que), vista clearing & monumentation St. Mary's River, inspection & monumentation Rainy River, inspection & monumentation 49th Parallel (PembTurtle Mts.), vista clearing 49th Parallel (Foothills to W. Koot.), vista clearing S.E. Alaska, vista clearing	Future Work
2017	North Line & Monument Brook, vista clearing St. John River, inspection & monumentation St. Francis River, vista clearing & mapping Southwest and South Line, vista clearing Highlands (S.W. Section), vista clearing West Line (Vt- Que), vista clearing & monumentation St. Mary's River, inspection & monumentation Rainy River, inspection & monumentation 49th Parallel (PembTurtle Mts.), vista clearing 49th Parallel (Foothills to W. Koot.), vista clearing S.E. Alaska, vista clearing North Line & Monument Brook, vista clearing Highlands (S.W. Section), vista clearing	Future Work
	North Line & Monument Brook, vista clearing St. John River, inspection & monumentation St. Francis River, vista clearing & mapping Southwest and South Line, vista clearing Highlands (S.W. Section), vista clearing West Line (Vt- Que), vista clearing & monumentation St. Mary's River, inspection & monumentation Rainy River, inspection & monumentation 49th Parallel (PembTurtle Mts.), vista clearing 49th Parallel (Foothills to W. Koot.), vista clearing S.E. Alaska, vista clearing North Line & Monument Brook, vista clearing Highlands (S.W. Section), vista clearing Halls Stream, vista clearing & mapping	
	North Line & Monument Brook, vista clearing St. John River, inspection & monumentation St. Francis River, vista clearing & mapping Southwest and South Line, vista clearing Highlands (S.W. Section), vista clearing West Line (Vt- Que), vista clearing & monumentation St. Mary's River, inspection & monumentation Rainy River, inspection & monumentation 49th Parallel (PembTurtle Mts.), vista clearing 49th Parallel (Foothills to W. Koot.), vista clearing S.E. Alaska, vista clearing North Line & Monument Brook, vista clearing Highlands (S.W. Section), vista clearing Halls Stream, vista clearing & mapping West Line (N.Y Que), vista clearing	Future Work  Future Work
2018	North Line & Monument Brook, vista clearing St. John River, inspection & monumentation St. Francis River, vista clearing & mapping Southwest and South Line, vista clearing Highlands (S.W. Section), vista clearing West Line (Vt- Que), vista clearing & monumentation St. Mary's River, inspection & monumentation Rainy River, inspection & monumentation 49th Parallel (PembTurtle Mts.), vista clearing 49th Parallel (Foothills to W. Koot.), vista clearing S.E. Alaska, vista clearing North Line & Monument Brook, vista clearing Highlands (S.W. Section), vista clearing Halls Stream, vista clearing & mapping	
	North Line & Monument Brook, vista clearing St. John River, inspection & monumentation St. Francis River, vista clearing & mapping Southwest and South Line, vista clearing Highlands (S.W. Section), vista clearing West Line (Vt- Que), vista clearing & monumentation St. Mary's River, inspection & monumentation Rainy River, inspection & monumentation 49th Parallel (PembTurtle Mts.), vista clearing 49th Parallel (Foothills to W. Koot.), vista clearing S.E. Alaska, vista clearing North Line & Monument Brook, vista clearing Highlands (S.W. Section), vista clearing Halls Stream, vista clearing & mapping West Line (N.Y Que), vista clearing	





6	Highlands (N.E. Section), vista clearing West Line (N.Y Que), vista clearing Niagara River, inspection & monumentation	
2019	49th Parallel (Minn Man.), vista clearing 49th Parallel (W. Koot. to Similk.), vista clearing	Future Work
	49 th Parallel (Similk. to Columbia V.), vista clearing	
	49th Parallel (Fraser & Columbia V.), vista clearing	